


Figure 1: Map of the Owhiro Stream catchment.

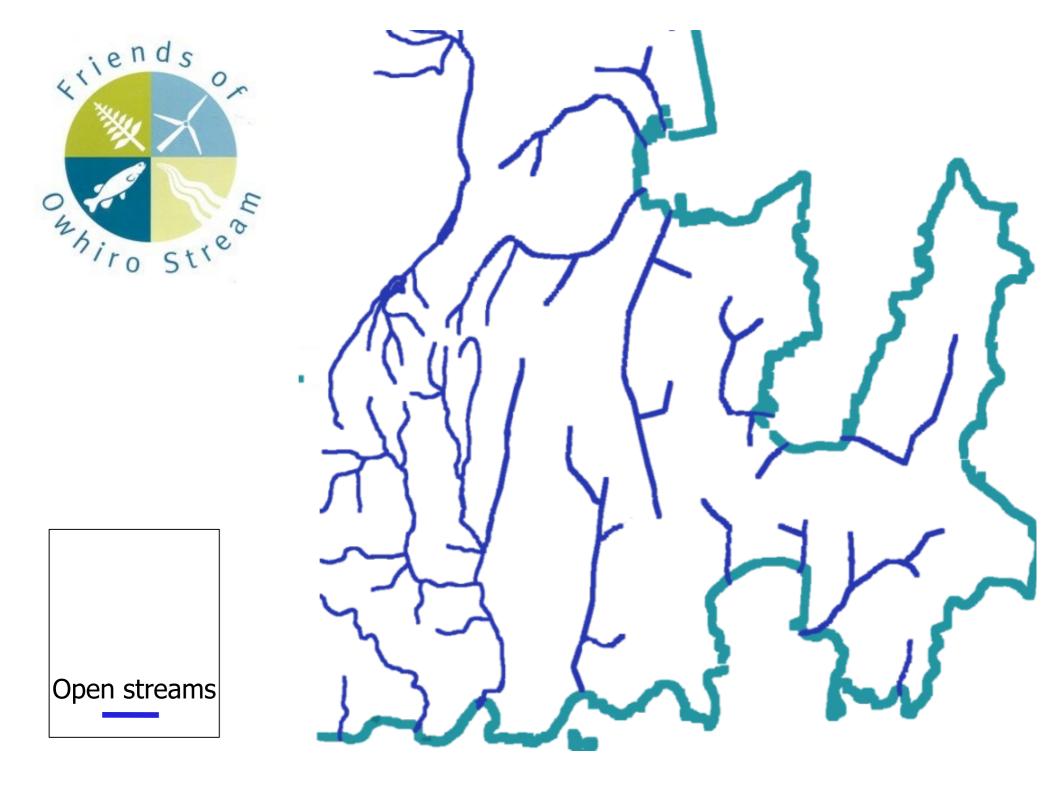
WCC Outer Green Belt Management Plan
Sector 7: Te Kopahou - Future Initiatives Proposed new main entrance Existing main entrance Maori Site (District Plan) ► OGB Entrance Point - Sector Boundary Shared Use Track ---- Walking Only Track Proposed New Track facilities ____ Stream Outer Green Belt Non-OGB Reserve OEI Covenant Te Rimirapa Landscape Feature Precinct Taputeranga Marine Reserve Determine and mark Skyline Track route Restore native forest on landfill buffer strip Manage rights of way on Hawkins Hill Road to benefit publicuse Hawkins M Work with landowners to protect and enhance biodiversity fencing feasibility Reclassify non-landfill land as scenic reserve. Ecological monitoring and surveys to update knowledge and inform future management · Continue weed and feral/post animal control · Protect/increase populations of threatened and rare biodiversity link to Tip . Consult community to assess and plan future track requirement · Develop and foster community care of special values WHIRO BAY Improve fish age at Hap Ran regular public and stability of Continue to protect Key Native Ecosystem education days for coastal road users Investigate and consult community on managin coast road vehicle use Investigate longroute round coast Important Natural Area OGB Area

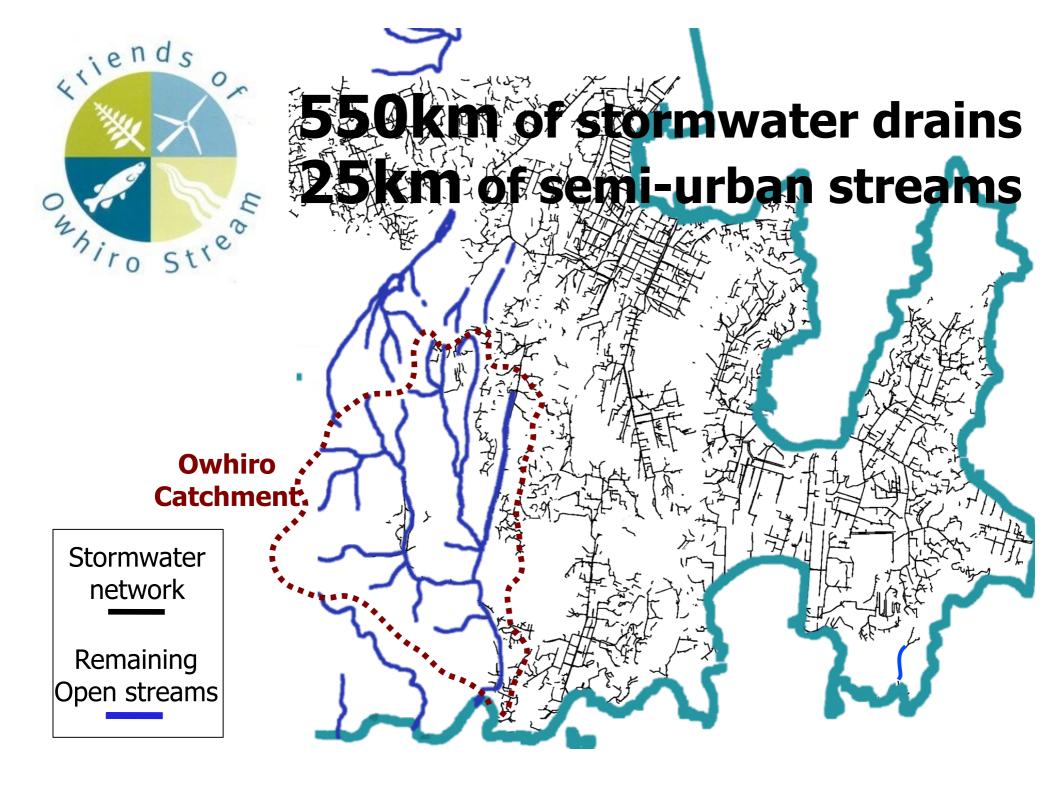




Ka ora te wai, ka ora te whenua Ka ora te whenua, ka ora te tangata

If the water is healthy, then the land is healthy If the land is healthy, then the people are healthy









Impact









