ORDINARY MEETING

OF

STRATEGY AND POLICY COMMITTEE

MINUTES

Time: 9:30am

Date: Wednesday, 4 November 2020

Venue: Ngake (16.09)

Level 16, Tahiwi 113 The Terrace Wellington

PRESENT

Mayor Foster

Councillor Calvert (Deputy Chair)

Councillor Condie (via audiovisual link)

Councillor Day (Chair)

Councillor Fitzsimons

Councillor Foon

Deputy Mayor Free

Councillor Matthews

Councillor O'Neill

Councillor Pannett

Councillor Paul

Councillor Rush

Councillor Sparrow (via audiovisual link)

Councillor Woolf

Councillor Young

TABLE OF CONTENTS 4 NOVEMBER 2020

Busi	Business Page		Page No.
1.	Mee	eting Conduct	5
	1.1	Karakia	5
	1.2	Apologies	5
	1.3	Conflict of Interest Declarations	5
	1.4	Confirmation of Minutes	5
	1.5	Items not on the Agenda	5
	1.6	Public Participation	5
2.	Gen	eral Business	6
	2.1	Our City Tomorrow: Draft Spatial plan for Wellington G Hearings	City 7

1. Meeting Conduct

1.1 Karakia

The Chairperson declared the meeting open at 9:32 am and invited members to stand and read the following karakia to open the meeting.

Whakataka te hau ki te uru, Cease oh winds of the west

Whakataka te hau ki te tonga. and of the south

Kia mākinakina ki uta,Let the bracing breezes flow,Kia mātaratara ki tai.over the land and the sea.

E hī ake ana te atākura. Let the red-tipped dawn come

He tio, he huka, he hauhū. with a sharpened edge, a touch of frost,

Tihei Mauri Ora! a promise of a glorious day

1.2 Apologies

Moved Councillor Day, seconded Councillor Matthews, the following motion

Resolved

That the Strategy and Policy Committee:

- 1. Accept the apology from
 - a) Councillor Young and Councillor Sparrow for partial absence; and
 - b) Councillor Pannett and Councillor Rush for early departure.

Carried

1.3 Conflict of Interest Declarations

No conflicts of interest were declared.

1.4 Confirmation of Minutes

There were no meeting minutes for the committee to confirm.

1.5 Items not on the Agenda

There were no items not on the agenda.

1.6 Public Participation

There was no public participation as this meeting was scheduled to only hear oral submitters.

STRATEGY AND POLICY COMMITTEE 4 NOVEMBER 2020

Absolutely Positively Wellington City Council
Me Heke Ki Pöneke

2. General Business

(Deputy Mayor Free left the meeting at 10:04)
(Councillor Fitzsimons left the meeting at 10:06 am)
(Deputy Mayor Free returned to the meeting at 10:07 am)
(Councillor Fitzsimons returned to the meeting at 10:08 am)
(Deputy Mayor Free left the meeting at 10:08 am)
(Deputy Mayor Free returned to the meeting at 10:11 am)

The meeting adjourned at 10:32 am and reconvened at 10:46 am with the following members present: Mayor Foster, Councillor Calvert, Councillor Condie, Councillor Day, Councillor Fitzsimons, Councillor Foon, Deputy Mayor Free, Councillor Matthews, Councillor O'Neill, Councillor Pannett, Councillor Paul, Councillor Rush, Councillor Woolf, Councillor Young

The meeting adjourned at 11:15 am and reconvened at 11:31 am with the following members present: Mayor Foster, Councillor Calvert, Councillor Condie, Councillor Day, Councillor Fitzsimons, Councillor Foon, Deputy Mayor Free, Councillor Matthews, Councillor O'Neill, Councillor Pannett, Councillor Paul, Councillor Rush, Councillor Woolf

The meeting adjourned at 11:59 am and reconvened at 12:35 pm with the following members present: Mayor Foster, Councillor Calvert, Councillor Condie, Councillor Day, Councillor Fitzsimons, Councillor Foon, Deputy Mayor Free, Councillor Matthews, Councillor O'Neill, Councillor Pannett, Councillor Paul, Councillor Rush, Councillor Woolf

(Councillor Calvert left the meeting at 12:50 pm) (Councillor Calvert returned to the meeting at 12:55 pm)

(Deputy Mayor Free left the meeting at 1:28 pm) (Councillor Pannett left the meeting at 1:46 pm) (Councillor Paul left the meeting at 1:56 pm) (Councillor Paul returned to the meeting at 1:58 pm)

The meeting adjourned at 2:03 pm and reconvened at 2:15 pm with the following members present: Mayor Foster, Councillor Calvert, Councillor Condie, Councillor Day, Councillor Fitzsimons, Councillor Foon, Deputy Mayor Free, Councillor Matthews, Councillor O'Neill, Councillor Paul, Councillor Rush, Councillor Woolf

2.1 Our City Tomorrow: Draft Spatial plan for Wellington City Hearings

Moved Councillor Day, seconded Councillor Rush, the following motion

Resolved

That the Strategy and Policy Committee:

- 1. Receive the information.
- 2. Hear the oral submitters and thank them for speaking to their submissions.

Carried

Secretarial note: The following members of the public spoke to their written submissions.

Time	Name	Submission ID
9:35	Patrick Morgan	DSP-2177
9:40	Centre for Sustainable Cities - Paul Blaschke	DSP-2181
9:50	Historic Places Wellington - Felicity Wong and Ben Schrader	DSP-865
10:00	Charlie Crighton	DSP-475
10:05	Peter Steven	DSP-2255
10:10	Stephanie Cairns	DSP-2632
10:15	Madison McVie	DSP-1790
10:20	Chris Watson	DSP-519
10:45	Stephen Minto	DSP-2649
10:50	Phil Kelliher	DSP-2264
10:55	Brian Thomas McKenna	DSP-201
11:05	Wilton Residents' Society - Diana R. Ranger	DSP-704
11:30	Greater Brooklyn Residents Association - Ian Paterson and Sam Donald	DSP-1007
11:40	CCS Disability Action Wellington Branch - Raewyn Hailes	DSP-2313
11:50	Catharine Underwood	DSP-450
12:35	Tracy White	DSP-2812
12:40	Rhys Weyburne	DSP-2351
12:45	Rhys Phillips on behalf of Matthew Pankhurst	DSP-2350/DSP-
12:50	Rhys Phillips	2349
12:55	Andrew Bowman	DSP-157
13:00	ICNZ - Tim Grafton	DSP-2101

STRATEGY AND POLICY COMMITTEE 4 NOVEMBER 2020

Absolutely Positively **Wellington** City Council

Me Heke Ki Pōneke

13:10	Wellington Chamber of Commerce - John Milford	DSP-1397
13:20	Victoria University of Wellington Students' Association - Grace Carr + Joanna	DSP-981
13:30	Martin S. Jenkins	DSP-1871
13:40	Property Council - James Kennelly & Paul Robinson	DSP-1200
13:50	Steve Walters	DSP-2664

Tabled documents

Attachments

- 1 Charlie Crighton
- 2 Brian McKenna
- 3 Greater Brooklyn Residents Association
- 4 CCS Disability Action Wellington Branch
- 5 Steve Walters
- 6 Martin Jenkins

The meeting concluded at 2:17 pm with the reading of the following karakia:

Unuhia, unuhia, unuhia ki te uru tapu nui Kia wātea, kia māmā, te ngākau, te tinana, te wairua I te ara takatū Koia rā e Rongo, whakairia ake ki runga Kia wātea, kia wātea Āe rā, kua wātea! Draw on, draw on
Draw on the supreme sacredness
To clear, to free the heart, the body
and the spirit of mankind
Oh Rongo, above (symbol of peace)
Let this all be done in unity

Authenticated:	
	Chair



ORDINARY MEETING

OF

STRATEGY AND POLICY COMMITTEE

MINUTE ITEM ATTACHMENTS

Time:	9:30am
-------	--------

Date: Wednesday, 4 November 2020

Venue: Ngake (16.09)

Level 16, Tahiwi 113 The Terrace Wellington

Business		Page No.	
Tabled o	documents		
1.	Charlie Crighton	2	
2.	Brian McKenna	10	
3.	Greater Brooklyn Residents Association	17	
4.	CCS Disability Action Wellington Branch	29	
5.	Steve Walters	34	
6.	Martin Jenkins	47	

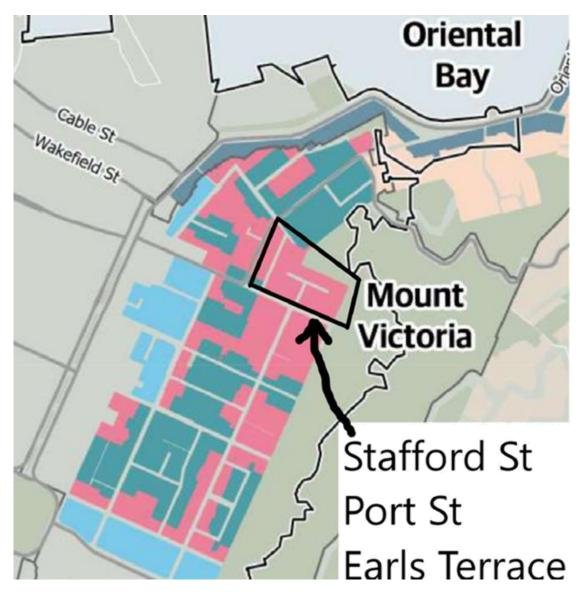
Draft Spatial Plan

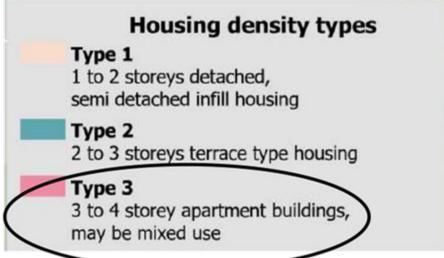
Stafford St, Port St and Earls Tce
Mount Victoria
Unsuitable for High Density Zoning

Charlie Crighton, 4 November 2020



Stafford St & Earls Tce, Mount Victoria From Waitangi Park





Only Type 1 house suitable for these three streets:

- Poor access via single lane roads
- Very steep
- Highly visible from Te Papa,
 Waitangi Park, Wellington
 Waterfront



Port Street, Mount Victoria

Very Steep 22% (1 in 4.5)

Very Narrow (single lane only)

Only access for Stafford Street





Stafford Street (West), Mount Victoria - Very Narrow



Stafford Street (East), Mount Victoria - Very Narrow & Steep



Earls Terrace, Mount Victoria - Very Narrow, Steep (17%, 1 in 5.8)

Stafford St Port St Earls Tce

- Poor, Steep, Narrow Access;
- 2) Limited Parking;
- 3) Small Sections;
- 4) Part of Iconic View



WCC Draft Spatial Plan

Comments on the attachment to our submission

Brian and Christine McKenna

4 Nicholson Road Khandallah Wellington 6035

NPS-UD section 2.3 Policy 3 says:

"In relation to tier 1 urban environments, regional policy statements and district plans enable:

- (a) ...
- (b) in metropolitan centre zones, building heights and density of urban form to reflect demand for housing and business use in those locations, and in all cases building heights of at least 6 storeys; and
- (c) building heights of [at] least 6 storeys within at least a walkable catchment of the following:
 - i) existing and planned rapid transit stops
 - (ii) the edge of city centre zones
 - (iii) the edge of metropolitan centre zones; and
- (d) ... "

We understand this policy is basis from which the Council's DPS Housing Density Types 4a and 4b were derived, however Council uses the term "Commercial Centre" rather than "Metropolitan Centre".

So what is a "Rapid Transit Service"?

The NPS-UP says:

"rapid transit service means any existing or planned frequent, quick, reliable and high-capacity public transport service that operates on a permanent route (road or rail) that is largely separated from other traffic"

- The current Johnsonville Line service does not meet the highlighted criteria. To do so it would have to be double lined.
- Given the steepness, narrowness and seismic instability it is unlikely that these criteria can ever be met. Why else was the Main Trunk line diverted in 1937?
- So Housing Density Type 4b (for Rapid Transit Stops) should not be applied to Crofton Downs, Ngaio, Khandallah or even Johnsonville.

Please note ...

 The council's Acting Chief Planning Officer, Moana Mackey, has pointed out to us that another MFE document* adds the following statement to its definition of Rapid Transit Services:

"Examples of existing rapid transit stops include train stations on the commuter rail services in Wellington and Auckland and bus stations on Auckland's Northern Busway." *

- We would like to point out that this statement does not say
 "... includes <u>all</u> train stations ...".
- The council must contest any inclusion of the Johnsonville Line as such an example of such.

^{*} Understanding and implementing intensification provisions for the National Policy Statement on Urban Development, Page 21, section 5.5.1

So what is a "Metropolitan Centre"?

 The NPS-UD does not define "metropolitan zones". It does define "Centre Zones" in section 1.4 "Interpretation", as meaning:

"any of the following zones:

- · city centre zone
- metropolitan centre zone
- · town centre zone
- local centre zone
- neighbourhood centre zone"
- Another MFE document* says:

"The metropolitan centre zone ... is intended to be secondary to the city centre zone in terms of scale and function, and above that of the town centre zone."

* Guidance for 12. District Spatial Layers Standard and 8. Zone Framework Standard, Page 9

With that in mind ...


- Why has Type 4a (for Metropolitan Centres) been applied to Churton Park, Marsden Village in Karori, Kelburn and Haitaitai?
- Khandallah, Ngaio and Crofton Downs should not be reclassified as Type 4a.
- Johnsonville could potentially be seen as a Metropolitan Centre and therefore be Type 4a but not given the current decline of the commercial centre.

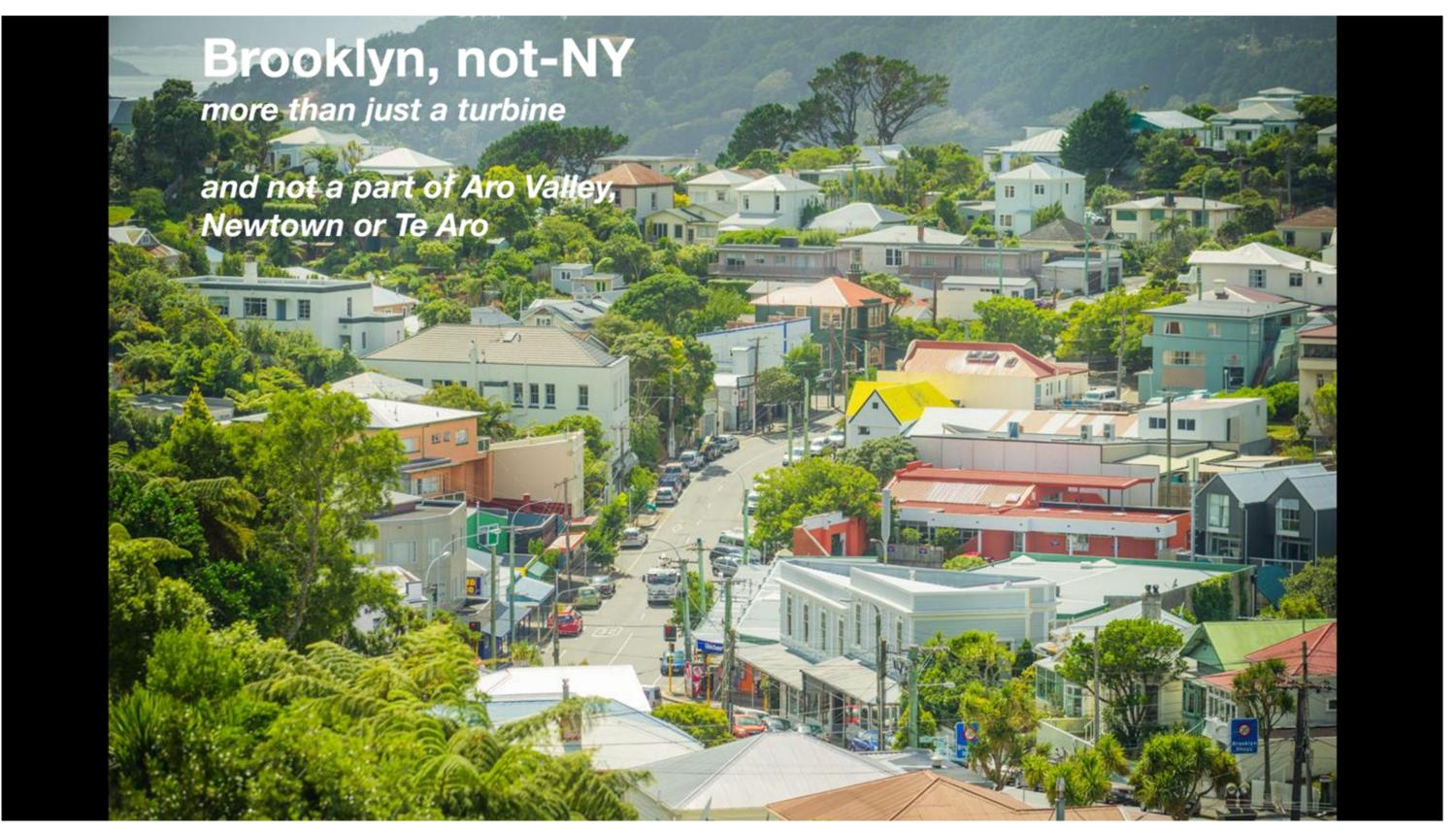
That's it!

Any questions?

Greater Brooklyn Residents Association Incorporated

GBRAI: Spatial Plan Consultation 2020
Katie Underwood (Chair), Sam Donald (Treasurer), Ian Patterson (Committee member)





Engagement Schedule: August - September 2020

Karori

Victoria University

Berhampore

Miramar

Johnsonville

Ngaio

Central City

Mt Victoria Community Meeting

Tawa

Central City

Kilbirnie Community Meeting

Thorndon

Central City

Berhampore Community Meeting


Karori

Newtown

Aro Valley

Hataitai

Brooklyn?









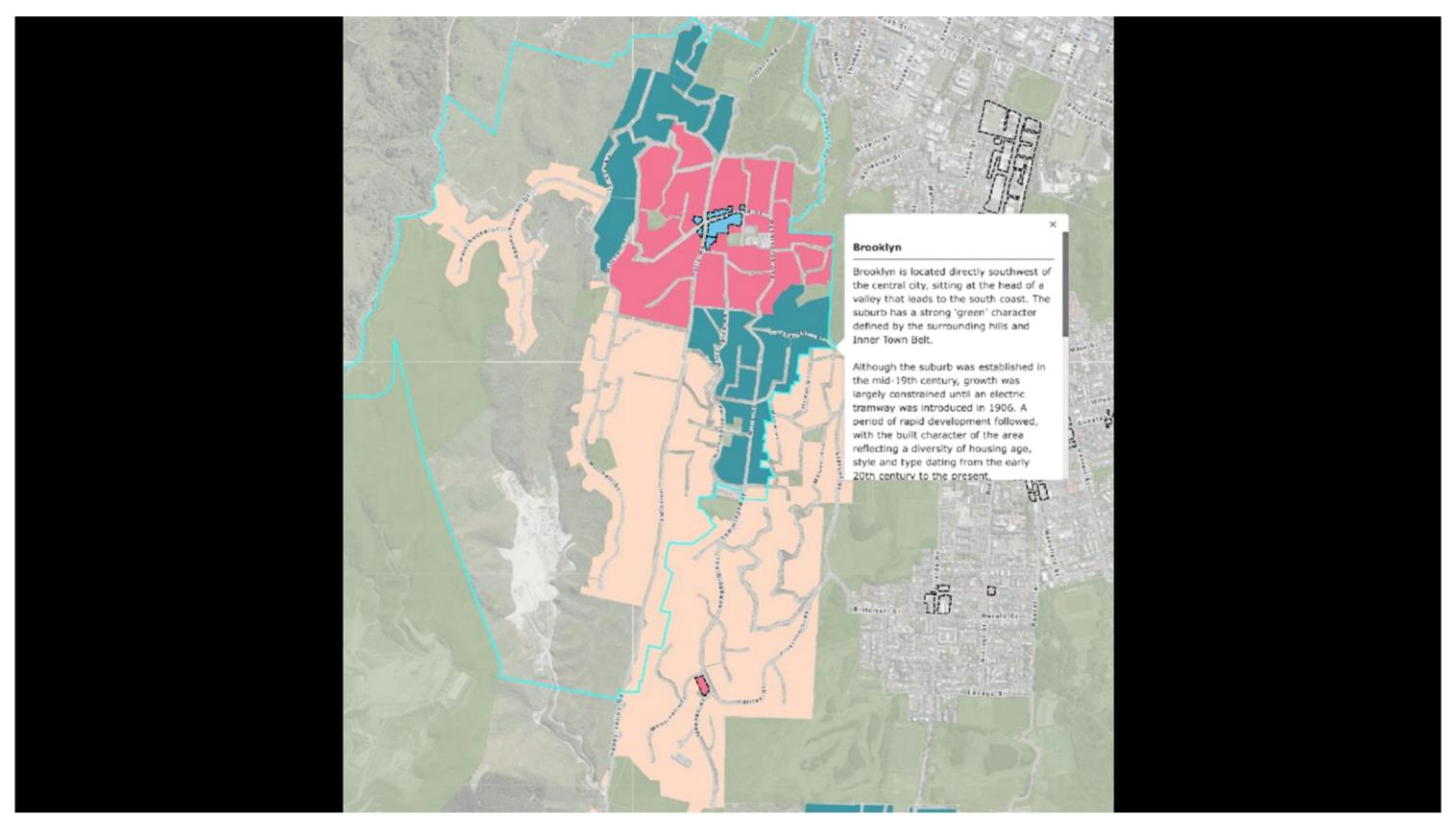


















TE HUNGA HAUĀ MAURI MŌ NGĀ TĀNGATA KATOA

CCS Disability Action Wellington City Council Spatial Plan

Raewyn Hailes – Central Region Access Coordinator.

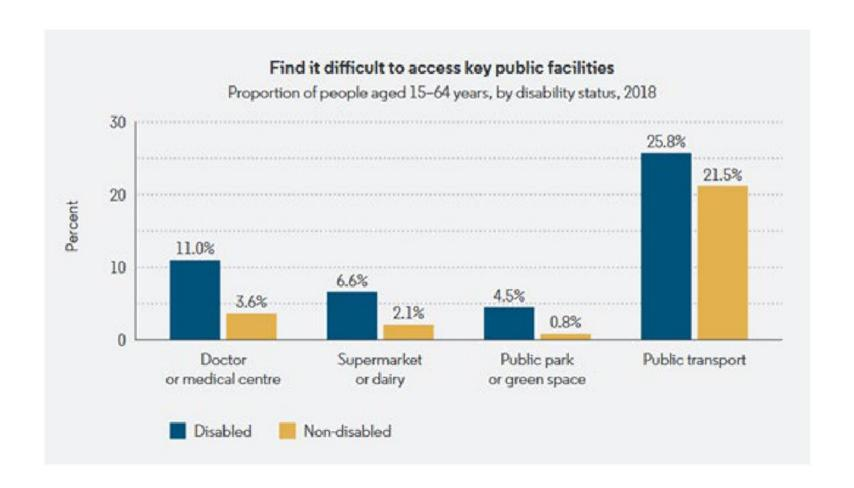


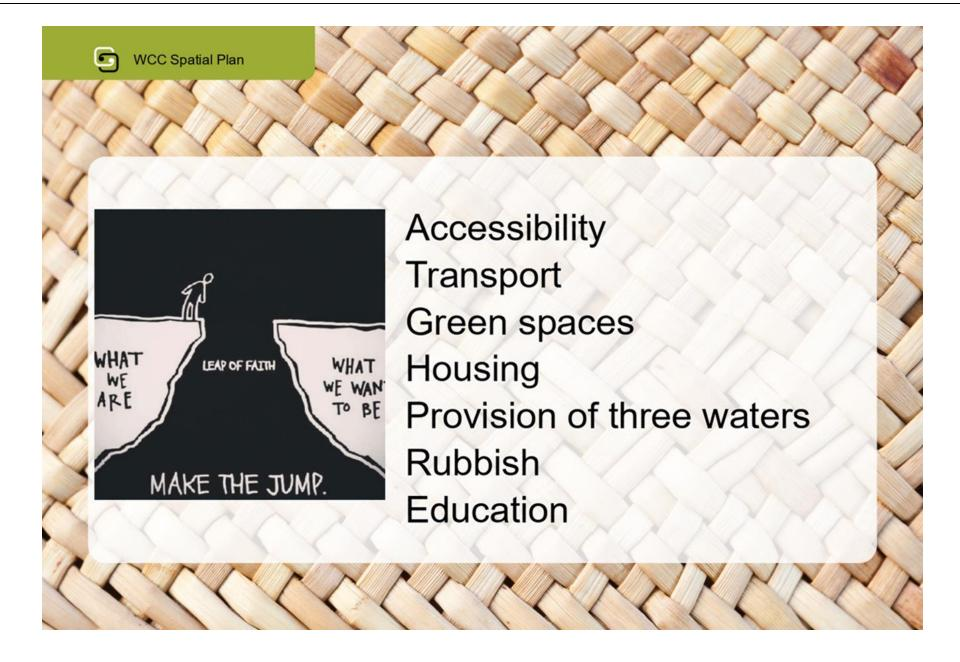
The disability gap 2018. A snapshot of life for disabled New Zealanders.

- How we work, live and connect with people affects everyone's wellbeing but the experiences we have are not equal for all New Zealanders.
- Disability data shows that disabled people are more likely to have worse outcomes than non-disabled people across many aspects of life. This is often more pronounced for those aged under 65.











TE HUNGA HAUĀ MAURI MŌ NGĀ TĀNGATA KATOA

We'd love to continue the conversations with you

- **10** 04 5678913
- Raewyn.Hailes@ccsdisabilityaction.org.nz
- www.Facebook.com/ccsDisabilityAction
- www.Twitter.com/ccsDisabilityA
- http://nzlinkedin.com/company/ccs-disability-action
- www.ccsDisabilityAction.org.nz
- Registered Charity Number: CC30070

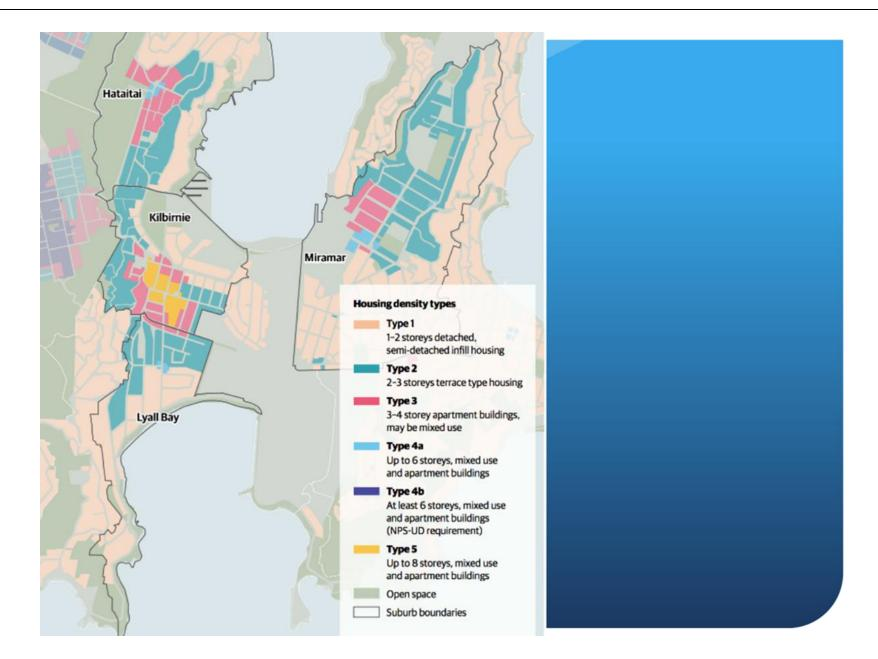
Potential Impact of the Draft Spatial Plan on Lyall Bay

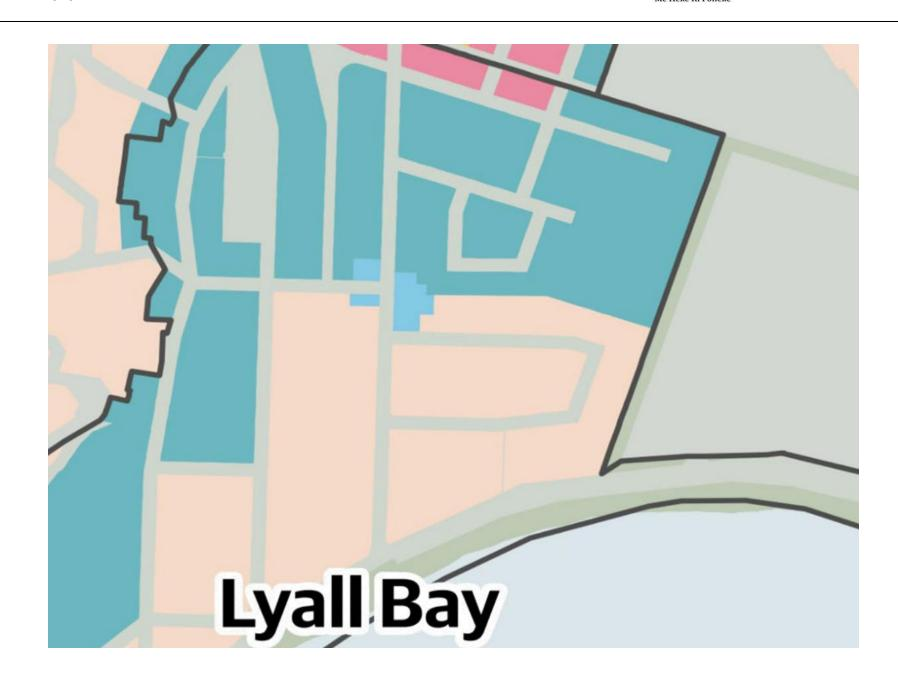
Steve Walters, 4 Nov 2020

Content

- 1. Potential outcomes of the DSP for Lyall Bay
- 2. Impact of the DSP on Lyall Bay
- 3. Conclusions for Lyall Bay

1. Potential outcomes of the Draft Spatial Plan for Lyall Bay







2. Impact of Draft Spatial Plan on Lyall Bay

