ORDINARY MEETING

OF

PŪRORO ĀMUA | PLANNING AND ENVIRONMENT COMMITTEE

MINUTES

Time: 1:30pm

Date: Tuesday, 2 August 2022

Venue: Ngake (16.09)

Level 16, Tahiwi 113 The Terrace Wellington

PRESENT

Mayor Foster

Deputy Mayor Free

Councillor Calvert

Councillor Condie (via audiovisual link)

Councillor Day

Councillor Fitzsimons

Councillor Foon

Liz Kelly (via audiovisual link)

Councillor Matthews

Councillor O'Neill (via audiovisual link)

Councillor Pannett (Chair)

Councillor Paul (Deputy Chair)

Councillor Woolf (via audiovisual link)

Councillor Young

PŪRORO ĀMUA | PLANNING AND ENVIRONMENT COMMITTEE 2 AUGUST 2022

TABLE OF CONTENTS2 AUGUST 2022

Bus	Business Page No.			
1.	1. Meeting Conduct		5	
	1.1	Karakia	5	
	1.2	Apologies	5	
	1.3	Conflict of Interest Declarations	5	
	1.4	Confirmation of Minutes	5	
	1.5	Items not on the Agenda	5	
	1.6	Public Participation	6	
2.	2. General Business		6	
	2.1	Botanic Garden ki Paekākā to city Hearings	7	

1. Meeting Conduct

1.1 Karakia

The Chairperson declared the meeting open at 1:30pm and invited members to stand and read the following karakia to open the meeting.

Whakataka te hau ki te uru, Cease oh winds of the west

Whakataka te hau ki te tonga. and of the south

Kia mākinakina ki uta,

Kia mātaratara ki tai.

E hī ake ana te atākura.

Let the bracing breezes flow,
over the land and the sea.

Let the red-tipped dawn come

He tio, he huka, he hauhū. with a sharpened edge, a touch of frost,

Tihei Mauri Ora! a promise of a glorious day

1.2 Apologies

Moved Councillor Pannett, seconded Councillor Young

Resolved

 Accept the apologies received from Councillor O'Neill for partial absence, and Mayor Foster and Deputy Mayor Free for lateness.

Carried

Secretarial note: By leave of the meeting, apologies were accepted for Councillor Rush for absence.

1.3 Conflict of Interest Declarations

No conflicts of interest were declared.

1.4 Confirmation of Minutes

Moved Councillor Pannett, seconded Councillor Day

Resolved

1. Approves the minutes of the Pūroro Āmua | Planning and Environment Committee Meeting held on 23 June 2022, having been circulated, that they be taken as read and confirmed as an accurate record of that meeting.

Carried

1.5 Items not on the Agenda

There were no items not on the agenda.

PŪRORO ĀMUA | PLANNING AND ENVIRONMENT COMMITTEE 2 AUGUST 2022

Absolutely Positively **Wellington** City Council
Me Heke Ki Pöneke

1.6 Public Participation

There were no requests for public participation.

2. General Business

Secretarial note: The following members of the public spoke to their written submissions:

Name	Submission page number
River	14
Catharine Underwood	16
David Middleton (Tinakori Road Business and Residents Group)	21
Alyssa Barbieri	29
Dylan Cliff	30
Mark Skinner	31
Dr Anne Phillips	34
Nick Russ	39
Christian Williams (Nocar Cargo)	41
Chris Ford (Disabled Persons Assembly)	42
Alex Dyer (Cycle Wellington)	48
Richard Murcott	52
Andrew Jacombs	61
Vivienne Revell	68
Adam Cheney	70
Mazz Scannell	71
Murray Pillar	77
Jennifer Button (Friends of the Bolton Street Cemetery)	80
Michael Teague	82

(Councillor Paul left the meeting at 1:41pm.)

(Councillor Paul joined the meeting at 1:44pm.)

(Councillor Day left the meeting at 1:53pm.)

(Liz Kelly joined the meeting at 1:54pm.)

(Councillor Day joined the meeting at 1:57pm.)

(Councillor Woolf joined the meeting at 1:57pm.)

(Councillor O'Neill left the meeting at 2:00pm.)

(Deputy Mayor Free joined the meeting at 2:13pm.)

(Mayor Foster joined the meeting at 2:19pm.)

(Councillor Matthews left the meeting at 2:28pm.)

(Councillor Matthews joined the meeting at 2:30pm.)

The meeting adjourned at 2:43pm and returned at 3:00pm with the following members present: Councillor Pannett, Councillor Paul, Councillor Matthews, Councillor Day, Councillor Young, Councillor Calvert, Councillor Fitzsimons, Deputy Mayor Free, Mayor Foster, Liz Kelly, Councillor Condie and Councillor Woolf.

(Councillor Foon joined the meeting at 3:01pm.)

(Councillor Paul left the meeting at 3:54pm.)

(Councillor Paul joined the meeting at 3:55pm.)

(Councillor Day left the meeting at 4:09pm.)

PŪRORO ĀMUA | PLANNING AND ENVIRONMENT COMMITTEE 2 AUGUST 2022

Absolutely Positively Wellington City Council Me Heke Ki Pöneke

(Councillor Day joined the meeting at 4:11pm.) (Councillor Matthews left the meeting at 4:11pm.) (Councillor Matthews joined the meeting at 4:13pm.) (Councillor Day left the meeting at 4:20pm.)

2.1 Botanic Garden ki Paekākā to city Hearings

Moved Councillor Pannett, seconded Councillor Paul

Resolved

That the Pūroro Āmua | Planning and Environment Committee:

- Receive the information.
- 2. Hear the oral submitters and thank them for their submissions.

Carried

Attachments

- 1 David Middleton
- 2 Richard Murcott
- 3 Andrew Jacombs

(Councillor Fitzsimons left the meeting at 4:31pm.)

The meeting concluded at 4:32pm with the reading of the following karakia:

Unuhia, unuhia, unuhia ki te uru tapu nui Kia wātea, kia māmā, te ngākau, te tinana, te wairua I te ara takatū Koia rā e Rongo, whakairia ake ki runga Kia wātea, kia wātea Āe rā, kua wātea! Draw on, draw on Draw on the supreme sacredness To clear, to free the heart, the body and the spirit of mankind Oh Rongo, above (symbol of peace) Let this all be done in unity

Authenticated:_	
_	Chair

ORDINARY MEETING

OF

PŪRORO ĀMUA | PLANNING AND ENVIRONMENT COMMITTEE

MINUTE ITEM ATTACHMENTS

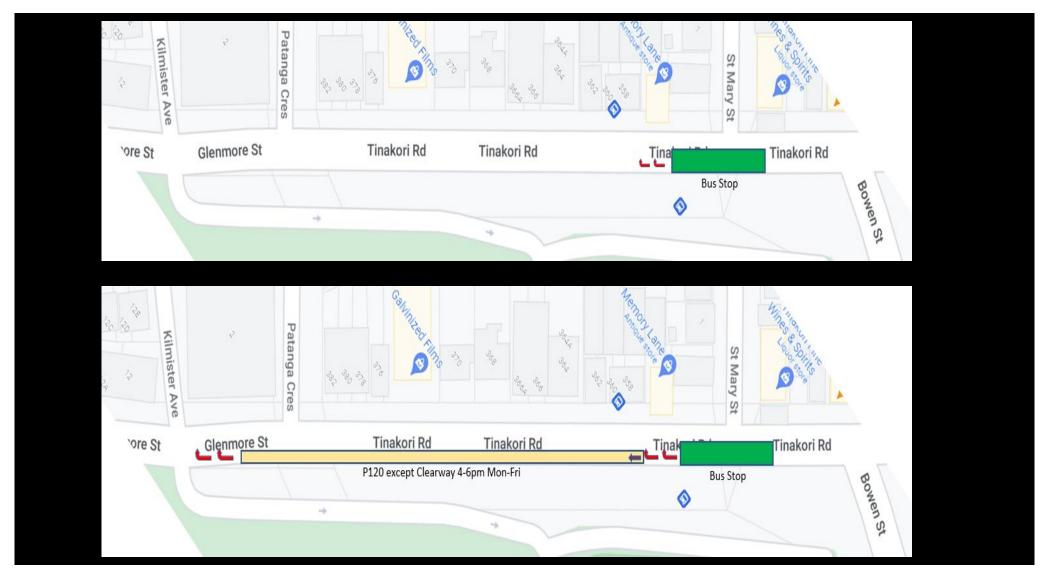
Time: 1:30pm

Date: Tuesday, 2 August 2022

Venue: Ngake (16.09)

Level 16, Tahiwi 113 The Terrace Wellington

Business		S	Page No.
2.1	Bot	anic Garden ki Paekākā to city Hearings	
	1.	David Middleton	2
	2.	Richard Murcott	4
	3.	Andrew Jacombs	12





WCC TR134-22 Proposed Cycle and Bus Lanes Botanic Gardens to Waterfront

R Murcott
Pedestrian / Cyclist
Thorndon

26 July 2022

I wish to represent my submission orally

A Very Problematic TR - changing regulations

- High on pedestrian marginalisation
- Low on pragmatism
- Zip consultation with traffic/roading engineers
- Low on data
- Lots of ideology
- Significant impacts on amenity
- Low on the option of improving road sharing

Safety

Trial road space "reallocations" have resulted in some wicked results.

Debris and rubbish continuously migrate to the edge of the road.

Especially in Wellington's terrain & weather.


The **safer** part of the road for two-wheeled vehicles is the regularly travelled, cleaner path.

The left side of the **shared** path on the roadway.

Mode change can be achieved by:

- road sharing
- road craft
- road user training

For **ALL** Road Users





Pedestrian Safety & Amenity

Bus users

should never feel competition from <u>private</u> vehicles

Marginalisation of the health & wellbeing of pedestrians

Pedestrians should not need to:

- feel intimidated by vehicles (vehicles lined-up to cross pedestrians' paths on/off the bus)
- step away from the natural footpath to access a bus
- encounter an unnecessary change of surface, or gradient
- hike extra distances from shelters and curbs merely to reach the bus

Tinakori Rd Bus Stop

vehicles should **not** be *enabled* to **overtake** a parked BUS **on the left**

Buses are manoeuvrable Park the bus beside the footpath curb

- guarantees no passing on the left



Proposed bus stop platform, Tinakori Rd https://www.transportprojects.org.nz/current/botanic-garden-to-city/project-details/

Lets **Stop** Wellington Moving!?

Why park a bus in the middle of the road?

The unintended consequences ... ? Esp. for lengthy stops

More honesty & transparency

- where's the traffic engineers'
 - evidence?
 - modelling?
 - convincing data?

Buses are manoeuvrable Park beside curb





Bus park marked in vellow

Safety

Do not ban this right hand turn

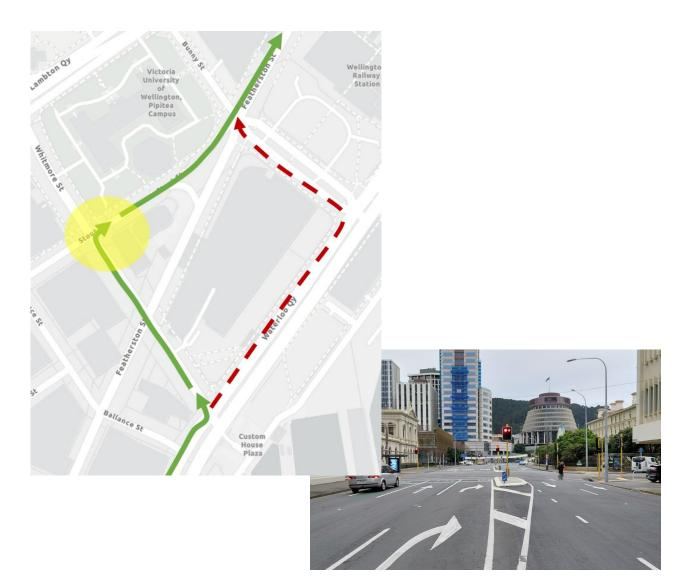
From Whitmore St into Stout St

Calmer route.

Banning would seriously limit navigation options.

More hazardous on the alternative route to Thorndon

- more traffic volume
- more pedestrians/railway station activity
- wind wash



Amenity

On street parking is essential for many citizens to access the major assets of the city's major amenity, the Town Belt, e.g. The Botanic Gardens, Anderson Park, Rose Gardens, The Dell, etc

For numerous well known reasons many citizens, families and visitors require a car to reach this destination

And to transport the things needed to undertake their activities when they get arrive.

Where's the data on the impact of removing so much on-street parking in Bowen St and Tinakori Rd?

i.e. the impacts on amenity.

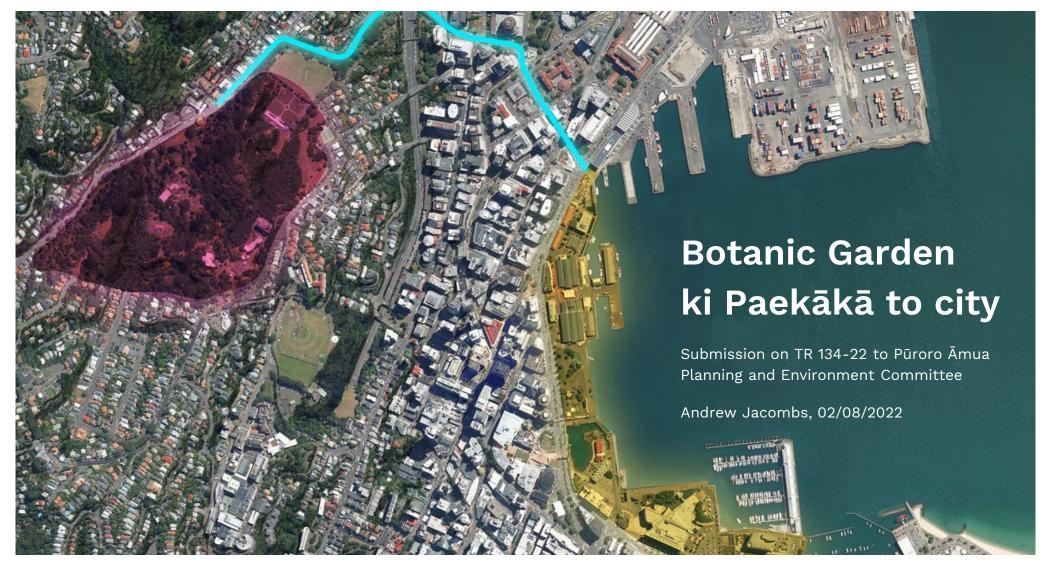
What about Glenmore St?

- the proposal is not transparent enough





Questions



Why I care about this, and you should too

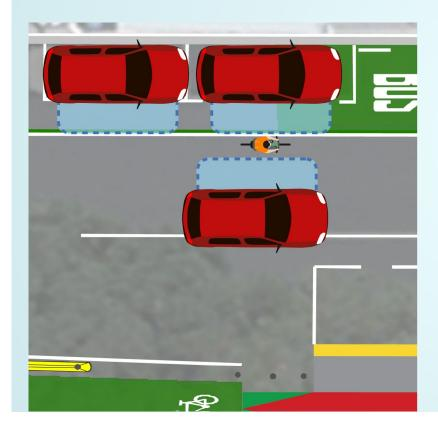
Safety for all road users

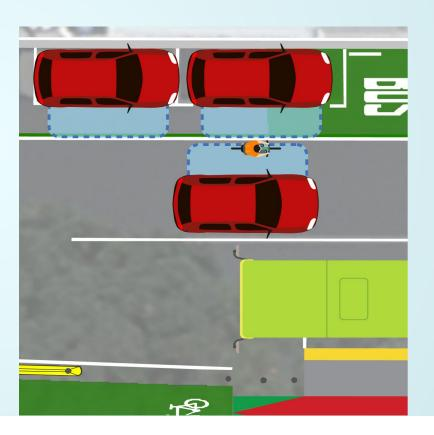


A vibrant city where children lead rich and happy lives

Climate action to reduce transport emissions

A 7–9am weekday bus lane means an unsafe road 94% of the time











Parking is a solvable problem



Presence of offstreet parking is unverified, and was determined by looking for garages, carports, and driveway space on Google street view and aerial imagery.

Your own policies and reports support a 24/7 bus lane





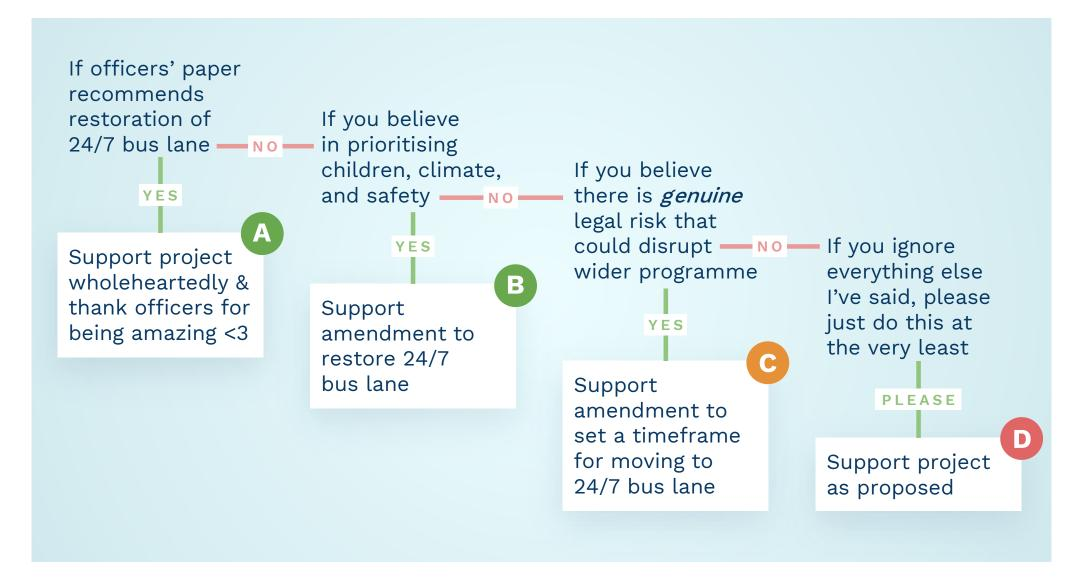




DRAFT







- 1. Please prioritise a city in which children can thrive
- 2. Please prioritise sustainable transport modes
- 3. Please prioritise safety of vulnerable road users
- 4. Please follow the policies you've already adopted

Thank you